



NIGERIAN METEOROLOGICAL AGENCY

NATIONAL WEATHER FORECASTING AND CLIMATE RESEARCH CENTRE, BILL CLINTON DRIVE, NNAMDI AZIKIWE INTERNATIONAL AIRPORT, P.M.B. 615, GARKI, ABUJA, NIGERIA

Agrometeorological Bulletin No.23, Dekad 2, AUGUST (11 –20) 2014 ISSN: 2315-9790

<u>SUMMAR</u>Y

The second dekad of August 2014 was characterized by the retreat (southward movement) of the Inter Tropical Discontinuity (ITD), however its position remained above the country with general widespread of rainfall activities across the country. Belownormal rainfall was recorded over Sokoto, Shaki, Oshogbo, Lokoja, Benin and Eket. The highest rainfall amount was recorded at Uyo with 195.6mm in 4 rain-days, followed by Abuja with 167.2mm in 7 rain-days and Abakaiki with 164mm in 4 rain-day. Maximum temperature values were now low with the highest value of 31.4°C over Nguru, while Jos recorded the lowest value of 23.2°C. Harvest of new yam, sweet potatoes, groundnut, fresh vegetables and corn/maize continued across the country; In the extreme North earthen and fertilizer applications were major activities during the dekad and would continue in the next dekad.

1.0 RAINFALL PARTERN

1.1 Rainfall Anomaly (Deficit / Surplus)

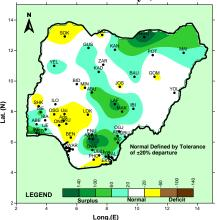
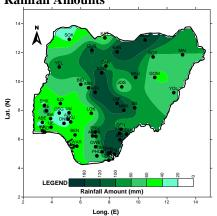


Fig.1: 2ND DEKAD AUGUST RAINFALL ANOMALIES

Fig.1 above shows the rainfall anomaly over the country and it reveals that areas in and around Nguru, Lafia, Asaba, and Ikeja had surplus rainfall anomalies, while Sokoto, Shaki, Lokoja, Akure, Benin, Eket and Port-Harcourt experienced deficit anomalies as compared to the normal (1981-2010). Yola and Gombe had shown recovery from the severe deficits experienced during the 1st dekad of August.

Rainfall Amounts

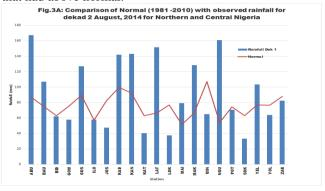


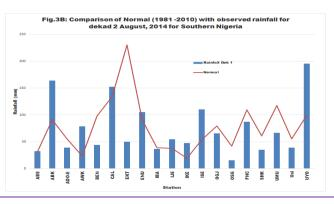
The actual observed rainfall amount measured over the country for the 2^{nd} dekad of August is shown in *Fig.*2

above. Most stations across the country recorded fairly good rainfall. The highest rainfall amount was recorded at Uyo with 195.6mm in 4 rain-days, followed by Abuja with 167.2mm in 7 rain-days and Abakaliki with 164mm in 4 rain-day.

1.2 COMPARISON OF NORMAL WITH ACTUAL RAINFALL FOR THE 2ND DEKAD OF AUGUST

Figs.3A and 3B below depict the comparison of the actual rainfall amounts measured and normal(long term averages) during the dekad over the northern and southern parts of the country respectively. Above-normal conditions were recorded over Abuja, Kaduna, Kano, Lafia and Nguru while Sokoto, Minna, Jos, Katsina and Gombe recorded below normal rainfall as seen in Fig.3A. Most stations in the South in Fig.3B recorded normal to below-normal rainfall except Abakaliki, Iseyin and Uyo that had above normal.





1.3 Number of Rain Days.

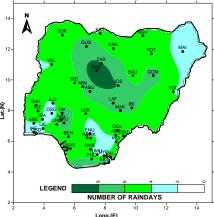


Fig.4: NUMBER OF RAIN DAYS

The rainfall distribution across the country is shown in Fig. 4 above and it reveals that most stations in the country recorded at least 2 rain-days except Oshogbo that had just 1 rain-day during the dekad. Stations in the South recorded as high as 4 to 8 rain-days and it was surprised to record as high as 10 rain-days in the North as reported in Kaduna. The rainfall distribution was quite adequate and good for rain-fed agriculture and it favoured crop growth and development and harvesting of root crops while it impacted farm weeding in some areas with high distributions.

2.0 SOIL MOISTURE CONDITION

Fig. 5 below shows the soil moisture indices across the country in the 2nd dekad of August and it indicates that the country was under normal to surplus soil moisture conditions except the Sokoto, Oshogbo, and Abeokuta that experienced deficit soil moisture.

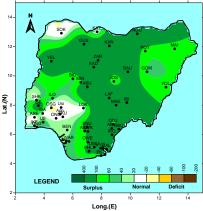


Fig.5: 2ND DEKAD OF AUGUST SOIL MOISTURE INDEX (SMI)

3.0 MAXIMUM TEMPERATURE TREND

3.1 Maximum Temperature Anomaly

Fig.6 below shows the maximum temperature anomaly across the country. It indicates that the country, generally experienced normal to colder than normal maximum temperature. However, Abakaliki, Awka, Port-Harcourt

and Calabar experienced warmer than normal temperature.

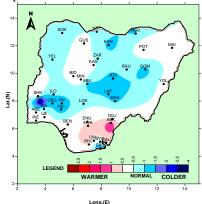


Fig.6: Maximum Temperature Anomaly.

3.2 Maximum Temperature Values.

The actual mean maximum temperature distribution across the country is shown in Fig. 7 below and it reveals that the extreme North of the country with exception of Kano and Gusau recorded maximum temperatures in the range of $30^{\circ}C$ to $32^{\circ}C$. The Central states had ranges from $24^{\circ}C$ to $30^{\circ}C$. Stations in the southern states recorded $30^{\circ}C$ and below. The highest value of $31.4^{\circ}C$ was recorded over Nguru, while Jos recorded the lowest value of 23.2°C

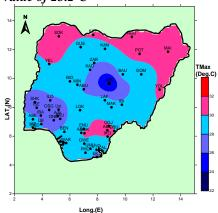


Fig. 7: Mean maximum Temperature

Fig.8: Normalized Difference Vegetative Index (NDVI)

WEATHER/AGRICULTURAL **OUTLOOK** FOR DEKAD 3 (21 TO 31), OF AUGUST 2014

4.1 Weather Outlook

The position of the Inter Tropical Discontinuity (ITD) is expected to oscillate between latitudes 17deg. N and 19degN. The northern part of the country is expected to have cloudy weather conditions with occasional thunderstorms/rains. The central part is expected to be cloudy with thunderstorm/rains while the inland and coastal areas are expected to be cloudy with rain showers.

The mean maximum temperatures in the North and the central will range from $24 \, {}^{o}C$ to $32 \, {}^{o}C$, while the mean minimum temperature will be between $16 \, {}^{o}C$ and $24 \, {}^{o}C$. In the inland and coastal areas, the mean maximum

temperatures are expected to lie between $27^{\circ}C$ and $30^{\circ}C$, while the mean minimum temperature will range from $20^{o}C$ to $23^{o}C$.

4.2 Agricultural Activity/Outlook

Harvesting of new yam, sweet potatoes, fresh corn and fresh vegetables was the major activity in the central southern states and will continue. In the North, farmers were engaged in harvesting of fresh vegetables and sweet potatoes, groundnut, earthen and fertilizer applications. Farmers are advised to use the NiMet's relevant publications and weather information such as the Drought and Flood Monitor bulletin, dekad agromet bulletin, daily weather information, etc.

TABLE OF AGROMETEOROLOGICAL DATA FOR THE DEKAD																	
	STATION	RAINFALL	RAINDAY	PET	TMAX	TMIN	GDD	RAD		MAIDU	79.3	3	41.7	31.3	22.9	190.9	17.5
	ABEOK	32.8	4	35.9	29	22.6	177.8	15.3		MAKURDI	128.4	6	37.2	28.9	21.9	174	16.1
	ABUJA	167.2	7	36.4	27.7	20.6	161.6	16.1		MINNA	65	6	38	29.1	21.7	174	16.4
	ABAK	164	4	39	30.5	23.3	189	16.5		NGURU	161	6	45.8	31.4	20.9	181.6	19.5
	AWKA	78.5	5	38.5	30.2	23.2	186.7	16.2		OGOJA	65.9	6	39.8	30.1	22.5	183.3	16.9
	BAUCHI	106.9	5	38.6	29	21.2	170.9	16.7		OSOGBO	15.4	1	31.9	26.6	20.9	157.3	14.2
	BENIN	43.9	6	34.2	28.5	22.8	176.2	14.7		PHC	87.4	6	37.8	29.3	22.3	178	16.2
	BIDA	62.2	5	38.9	29.9	22.4	181.3	16.6		POT	70.6	5	42	30.9	22.1	184.8	17.8
	CALABAR	152.4	5	36.8	28.7	22	173.3	15.9		SHAKI	35.1	5	33.7	26.9	20.7	157.7	14.9
	EKET	50.3	8	40	27.4	18.9	151.4	18		SOKOTO	33.1	5	40.9	30.6	22.2	183.9	17.3
	ENUGU	105.1	3	41.7	29.7	21	173.4	18		UMUAHIA	66.5	3	35.8	29.2	23	181.3	15.2
	GOMBE	57.7	7	37.7	28.3	20.7	165.2	16.5		UYO	195.6	4	35.4	28.4	22.2	173	15.3
	GUSAU	126.9	7	38.5	29.5	22	177.8	16.5		YELWA	103.5	4	38	30	22.8	183.9	16
	IBADAN	36.8	4	33	27.3	21.4	163.4	14.5		YOLA	64	4	37.5	30.4	23.3	188.2	15.7
	IJEBU	54.4	4	32.9	28	22.3	171.4	14.2		ZARIA	82.6	8	38.4	28.1	20.2	161.6	16.9
	IKEJA	47.7	2	34.5	28.5	22.5	175.1	14.8		ADO-EKITI	39.1	7	33.5	26.5	20.4	154.5	15
	ILORIN	57.8	4	35.5	27.6	20.9	162.6	15.6		USI-EKITI	39	7	42.5	26.6	16.1	133.2	19.8
	ISEYIN	110.1	6	32.2	26	20.2	150.7	14.5									
	JOS	47.6	8	33.9	23.2	15.8	115.1	16.4		Note:	ABIEALL	()					
										RAINFALL (mm)							

KANO 143.1 39.6 29.5 21.4 174.5 17.1

37.7

19.9

21.8

160.2

180.4

174.4

182

PET (mm/day) TMAX (°C)

TMIN (°C) GDD (day)

RAD (MJ/m²/day)

Dear All,

KADUNA

KATSINA

LAFIA

LOKOJA

Comments and suggestions on how to improve this publication are welcome. Agrometeorologists, Agriculturists, Extension Workers, Research Officers, Users and the General Public should kindly send feedback to:

17.2

17.4

The Director-General/CEO,

Nigerian Meteorological Agency (NiMet),

National Weather Forecasting and Climate

Research Centre, Nnamdi Azikiwe International

Airport, PMB 615 Garki, Abuja.

151.7

E-mail: agrometbulletin@nimet.gov.ng; NiMet WEB SITE: www.nimet.gov.ng