LESOTHO METEOROLOGICAL SERVICES (LEKALA LA TSA BOLEPI)



Ten-Day Agrometeorological Bulletin

11 – 20 April 2008



Issue No.20/2007-08

...dedicated to the agricultural community ... aimed at harmonizing agricultural activities with weather and climate

Contents Weather Summary Page 1 **Rainfall Situation** Page 1 **Temperature** Page 1 **Crop Stage and Condition** Page 1 **Dekadal Outlook** Page 2 **Rainfall and Temperature Summaries** Page3 **Glos6sary** Page 4

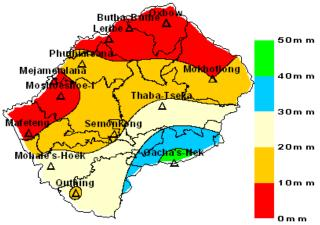
Highlights

- **Dry conditions persisted during the dekad.**
- **Cumulative rainfall remains normal.**
- □ Isolated rain expected.

Lesotho Meteorological Services Agrometeorological Section P.O. Box 14515 Maseru 100, Lesotho TEL: (+266) 22324374 FAX: (+266) 22325057/22350325 E-mail: <u>agrometeorology@lesmet.org.ls</u> http://www.lesmet.org.ls

WEATHER SUMMARY

Mostly isolated rain showers and thundershowers were observed during the last dekad. They resulted from mainly frequent passage of cold fronts in the southern parts of the country. Scattered rain and thundershowers with light snowfall in the highlands were observed on the last night of the dekad. The interior surface trough remained shallow and inactive. Summer type weather patterns which favor influx of tropical moist air from the north slowly retreated to the north.



RAINFALL SITUATION

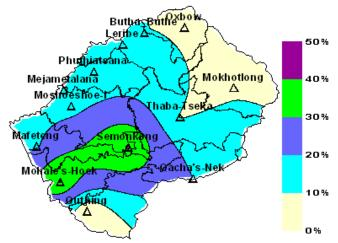
Map 1: April 2008, 2nd Dekad Rainfall

Second dekad of April had varied spatial distribution of rainfall. Highlands recorded above normal dekadal rainfall with the exception of Mokhotlong where rainfall was normal. Lowlands experienced below normal rainfall except at Mohale's Hoek. Highest dekadal rainfall was recorded at Qacha's Nek (46.7mm). Butha-Buthe (5mm) recorded lowest dekadal rainfall (see Map 1, Table 1 & Fig 1).

Rain days ranged from a single day at Butha-Buthe to six days at Qacha's Nek. That poor temporal distribution of rainfall reflects levels of dryness during the dekad under review.

Cumulative Rainfall Percentage Departure from Normal since September 2007.

Poor spatial and temporal distribution of rainfall at most places of the country have continued into the second dekad of April 2008. However, cumulative rainfall remains normal at most places and above normal in the region extending from Mohale's Hoek to Semonkong (see Map 2, Table 1 & Fig 2). This region has recorded less temporal variation of rainfall when compared to other parts of the country.



Map 2: Rainfall % Dep. from Normal (Sept 07-Apr 2nd Dek 08)

TEMPERATURE

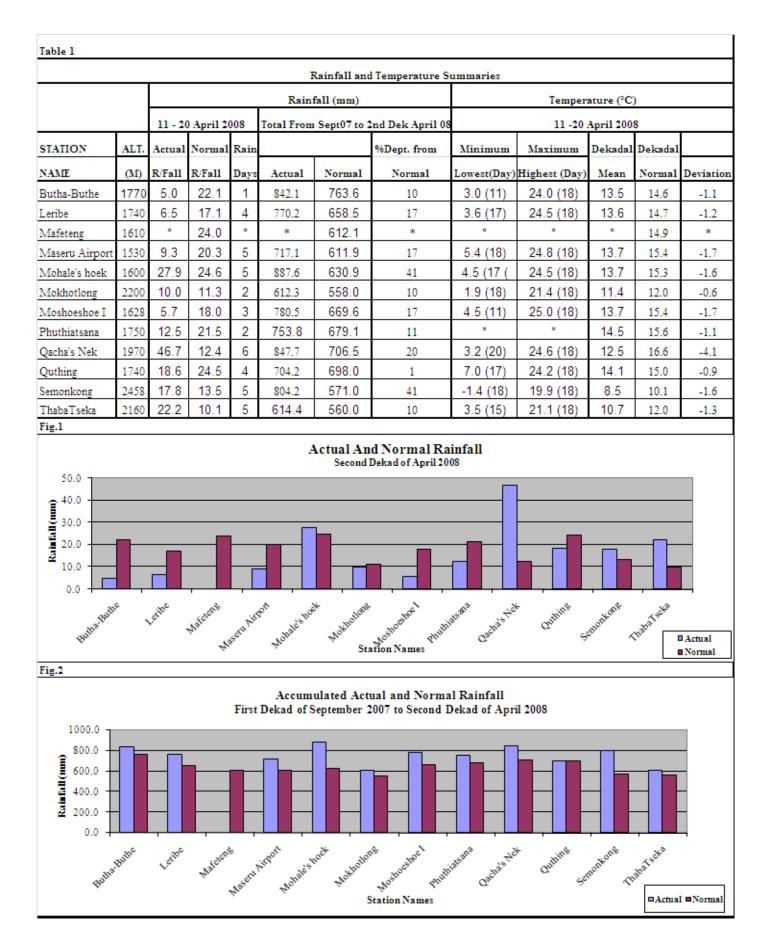
Mean temperatures during the dekad under continued to be below normal review countrywide for a third dekad in succession. This shows that temperatures have been cooler than normal since the third dekad of March. Lowest mean temperature deviation was at Oacha's Nek -4.1°C highest dekadal with and mean temperature deviation was -0.6°C at Mokhotlong.

CROP STAGE AND CONDITIONS

Maize and sorghum crop are at ripening stage, and are nearing full maturity. However, there are some few crops which are still at risk of being damaged by frost should it occur.

DEKADAL OUTLOOK 21- 30 April 2008

Light and isolated rain showers are anticipated mainly over the extreme eastern parts and in the south towards the end of the dekad.



Glossary

Dekad : Ten day period

Normal: Average figure over a specific time period.

% Rainfall Departure from Normal: (Actual Rainfall – Normal Rainfall)/ Normal Rainfall x 100

NDVI: Normalized Difference Vegetation Index – simply implies how good or bad the vegetation is for the specific period.

This Bulletin is issued during the Summer Cropping Season (October – April).

And it is

Produced by the

Lesotho Meteorological Services as a contribution to the

National Early Warning Unit for Food Security.

The Unit is coordinated by the Disaster Management Authority in the

Prime Minister's Office.

Comments and Contributions would be highly appreciated.